CONTENTS

Local services and amenities – page 3 Site Photos – page 36

HEACHAM LOCAL AMENITIES AND SERVICES

1,000m (1km)-12-13 minute walk800m-10 minute walk600m $-7\frac{1}{2}$ minute walk400m-5 minute walk

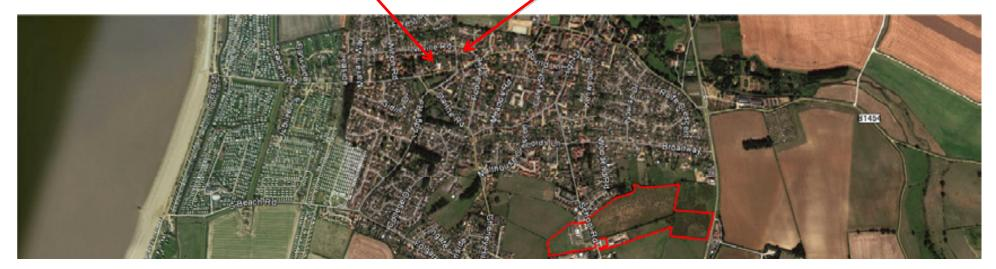




Appendix J - APP/V2635/W/14/2221650RD – Land off School Road, Heacham













Appendix J - APP/V2635/W/14/2221650RD - Land off School Road, Heacham














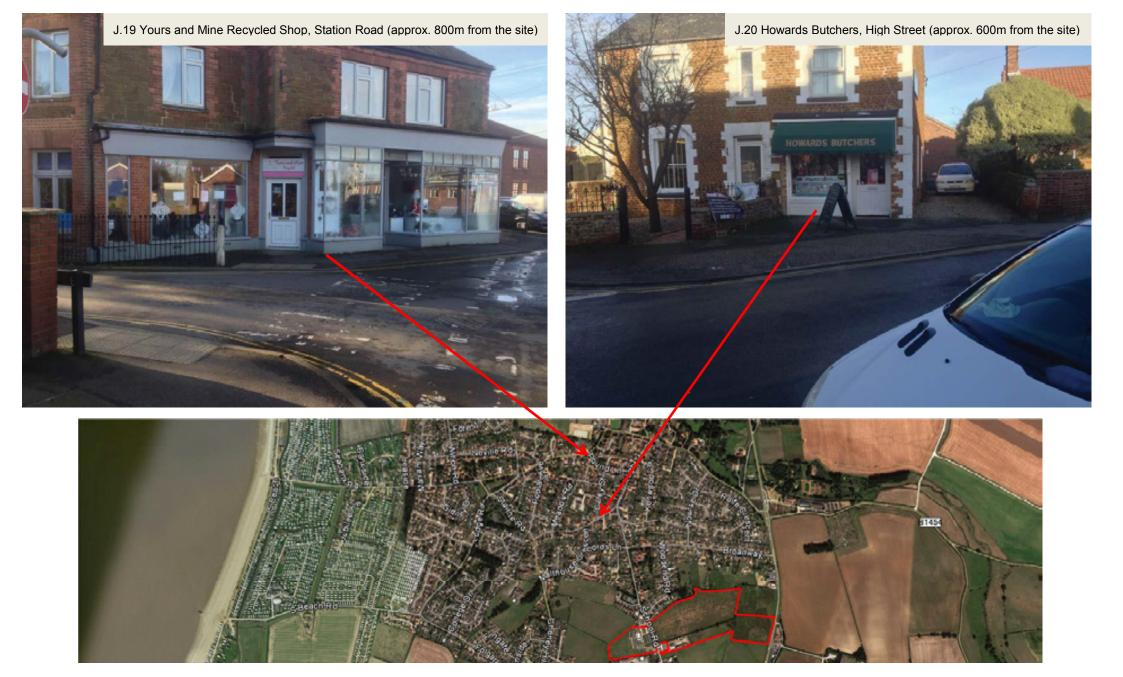


























16



















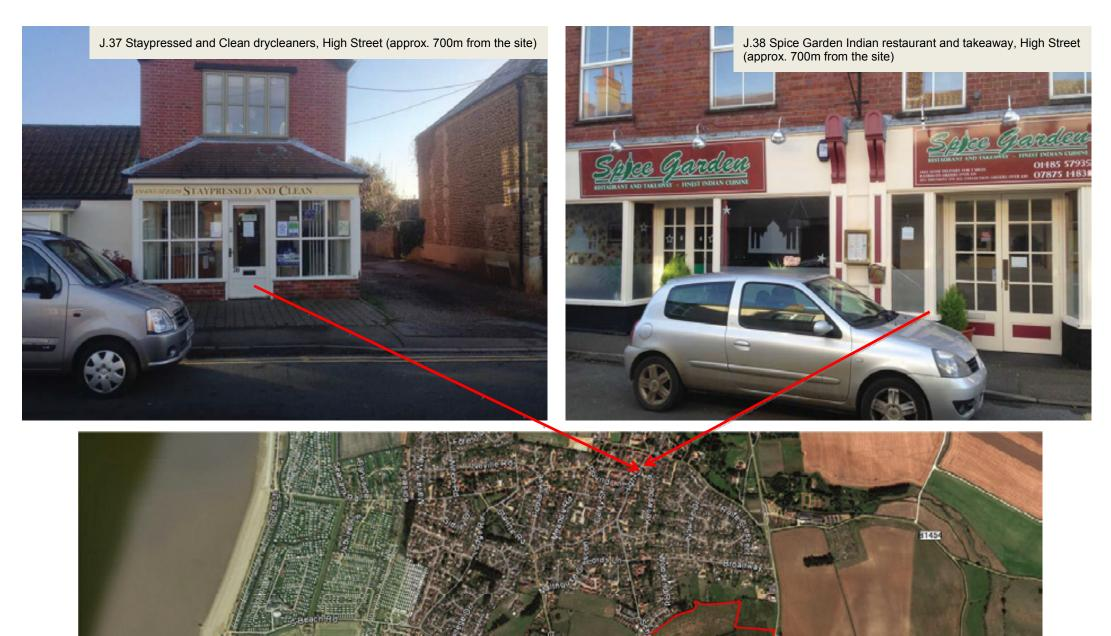
J.34 Heacham Youth and Community Trust Charity Shop, High Street (approx. 700m from the site)




































J.56 Heacham Manor and Golf Club, Hunstanton Road. Facilities include a hotel and a spa. (approx. 2,000m from the site – approx.1,200m north of map)









J.60 Hand Car Wash, Lynn Road (approx. 150m north of the site). New footpath will improve accessibility to existing and new residents by walking and cycling.





Appendix J - APP/V2635/W/14/2221650RD – Land off School Road, Heacham







SITE PHOTOS











Appendix J - APP/V2635/W/14/2221650RD – Land off School Road, Heacham

















